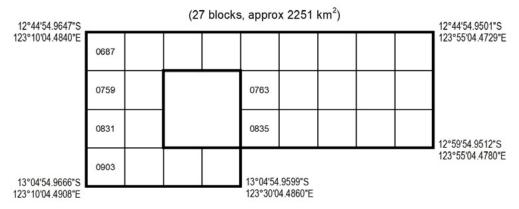
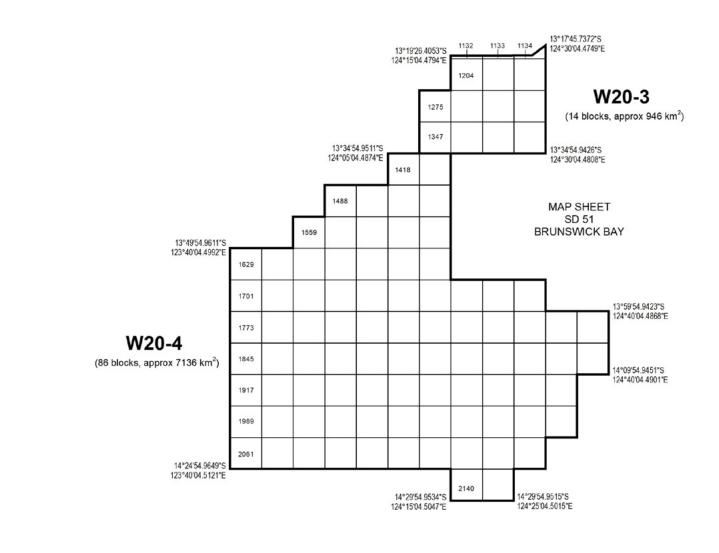
AC20-6



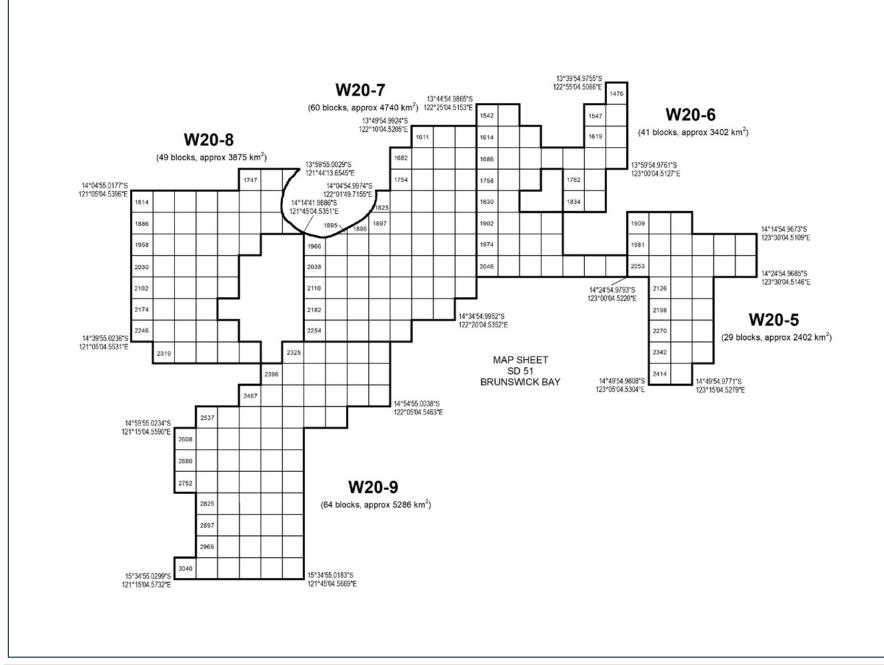
MAP SHEET SD 51 BRUNSWICK BAY

W20-3

W20-4



BROWSE BASIN | CASWELL SUB-BASIN



| W20-5 |
|-------|
| W20-6 |
| W20-7 |
| W20-8 |
| W20-9 |